

















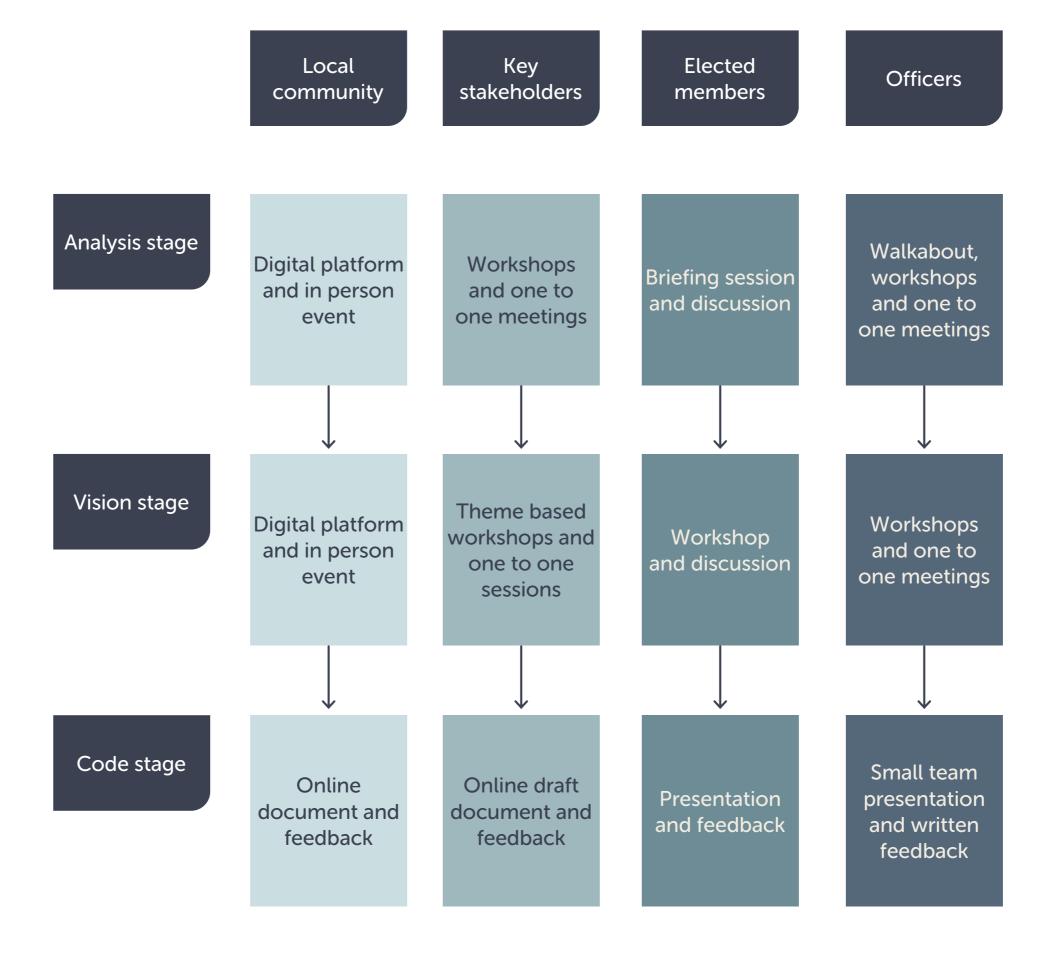




Engage 'wide and deep' at each code stage



DM and wider officer engagement throughout the process



Analyse the place for specific issues and challenges

Officer (and Member) sessions: Walkabouts, workshops, discussions













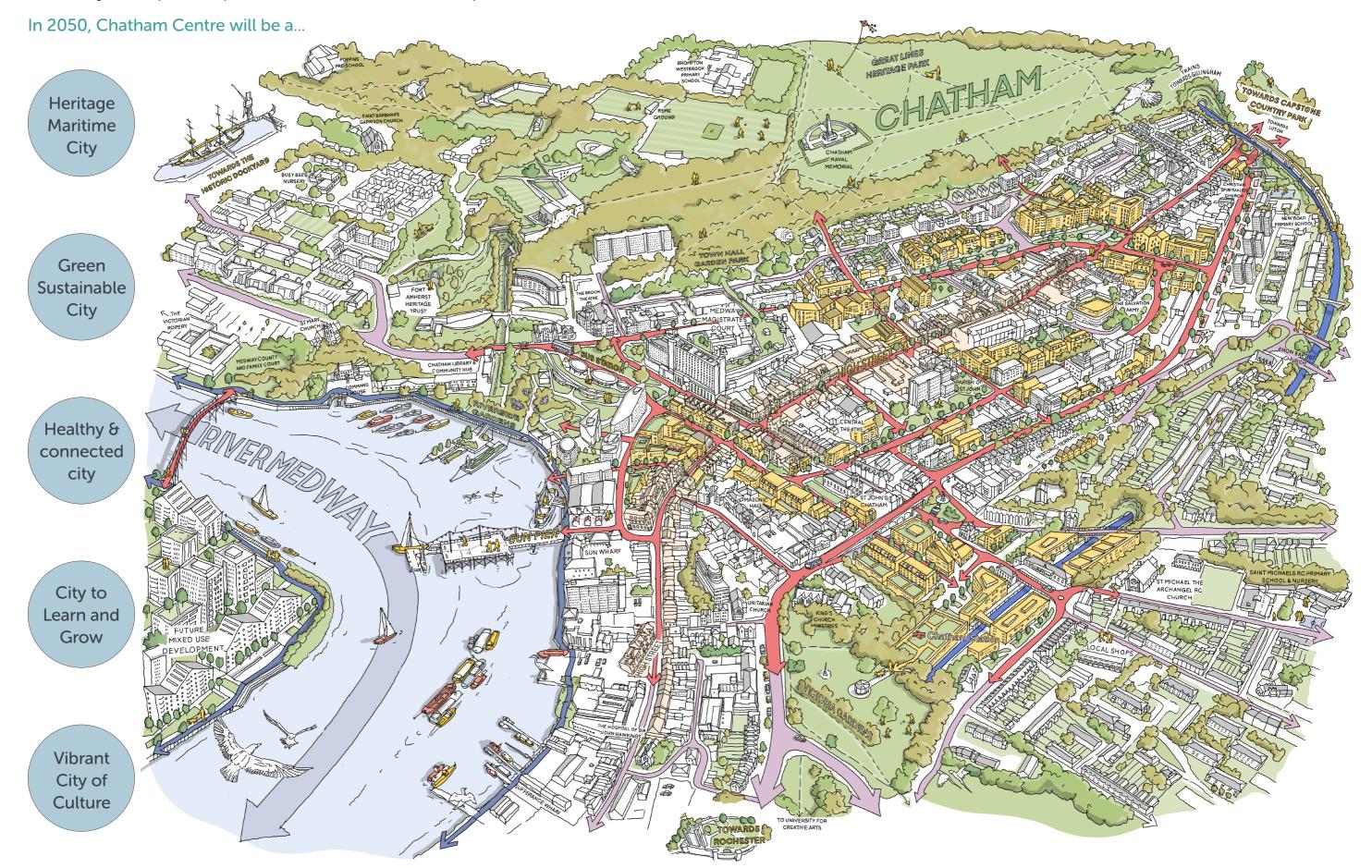




Set a place-specific vision

Medway

Identify the place potential for the wider place



Use Area Types and develop a Coding Plan

Medway


Chatham's Coding Plan sets the future context for specific areas based on streets



Urban Avenues Area Type



Transformation of large streets and dual carriageways into mid-rise urban avenues



Previous DM efforts to promote mid-rise development





Significant time and effort focused on height and massing, less time on other important aspects of form







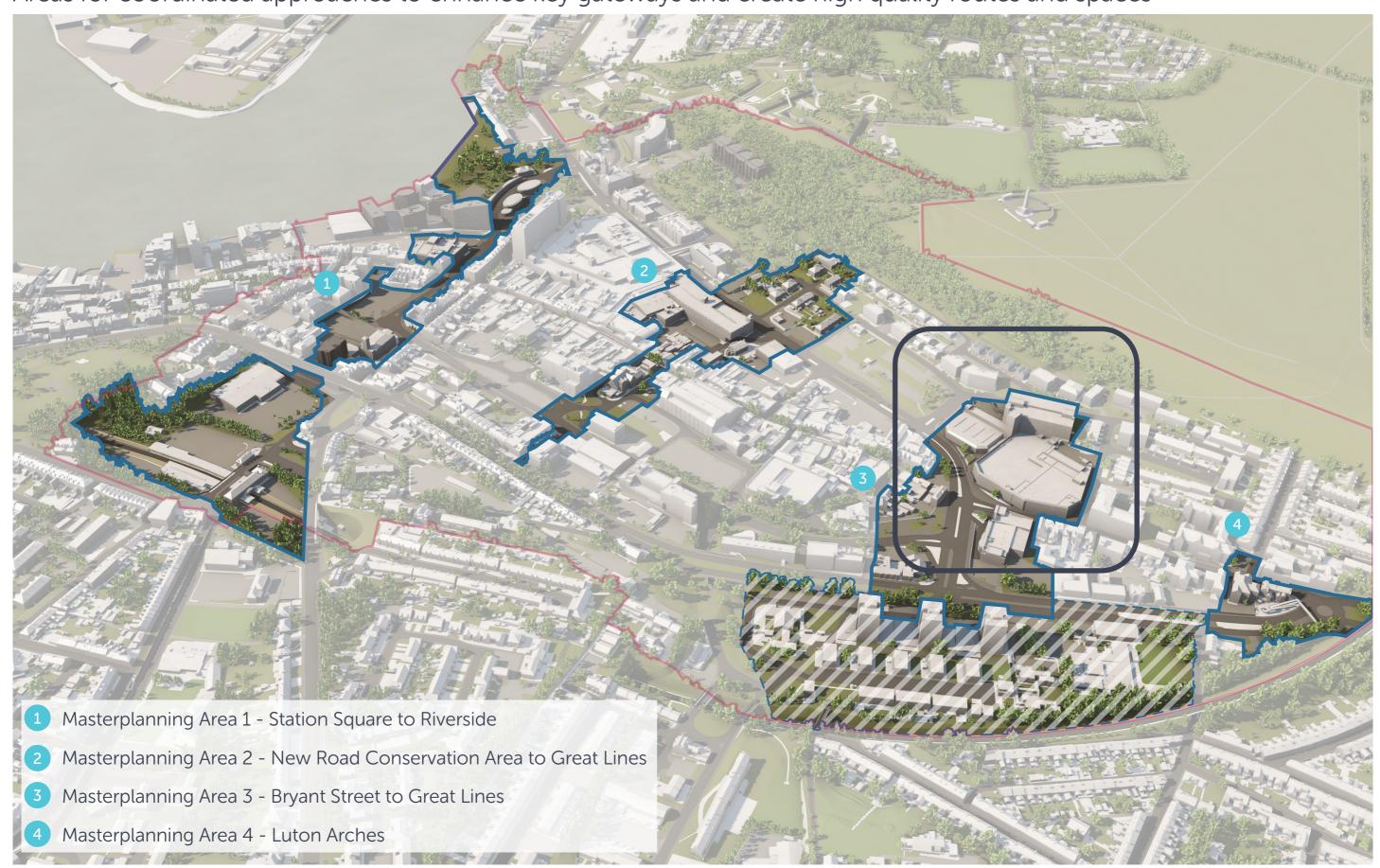


Proposals designed by BRL Architects

Vision (Masterplanning) - Illustrative Built Form




Areas for coordinated approaches to enhance key gateways and create high quality routes and spaces



The design code was developed as sites were coming forward



DM engagement created a dialogue between the emerging design code and live sites



Masterplanning Area 3 - Initial iteration

Prior to discussion with landowners, assumed site constraints





Masterplanning Area 3 aerial sketch

Masterplanning Area 3 - Second iteration

Medway

Revised constraints, incorporation of landowner aspirations, design code testing

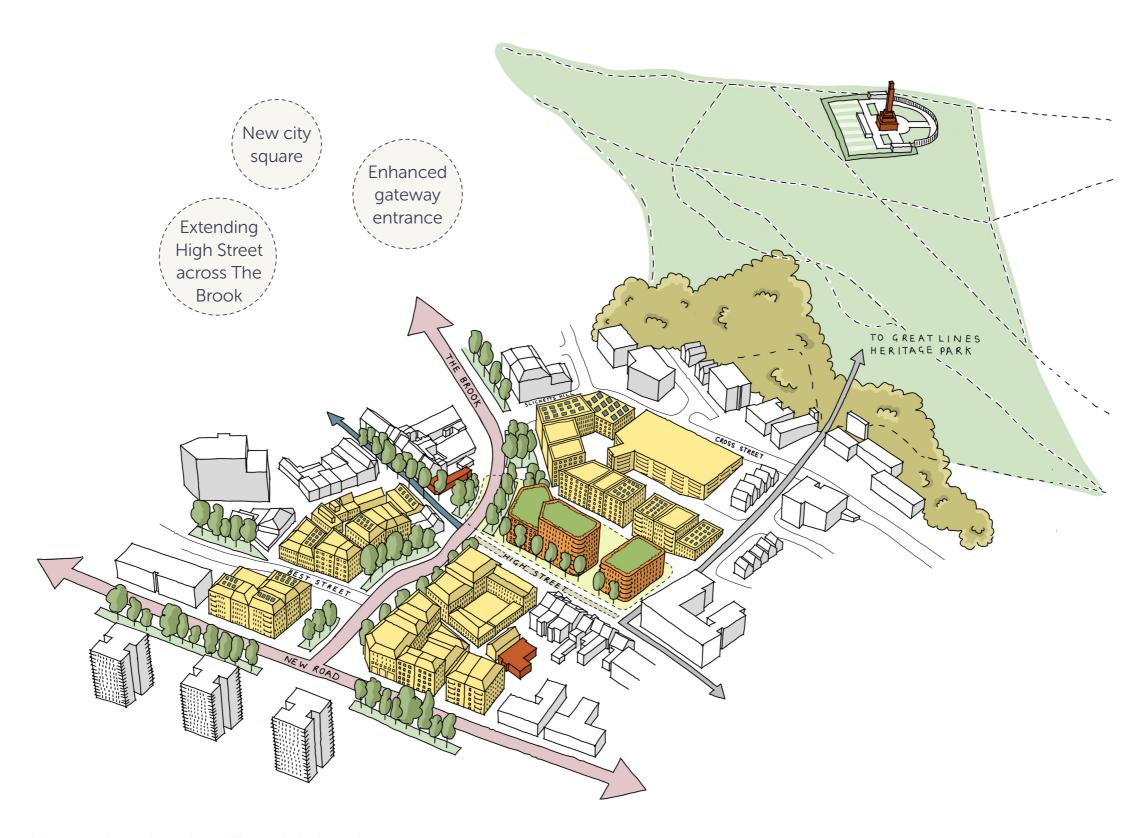


Masterplanning Area 3 urban structure, resulting plots and massing study

Masterplanning Area 3 - Third iteration



Revised approach embedding and balancing Council, community and landowner aspirations



Masterplanning Area 3 aerial sketch

